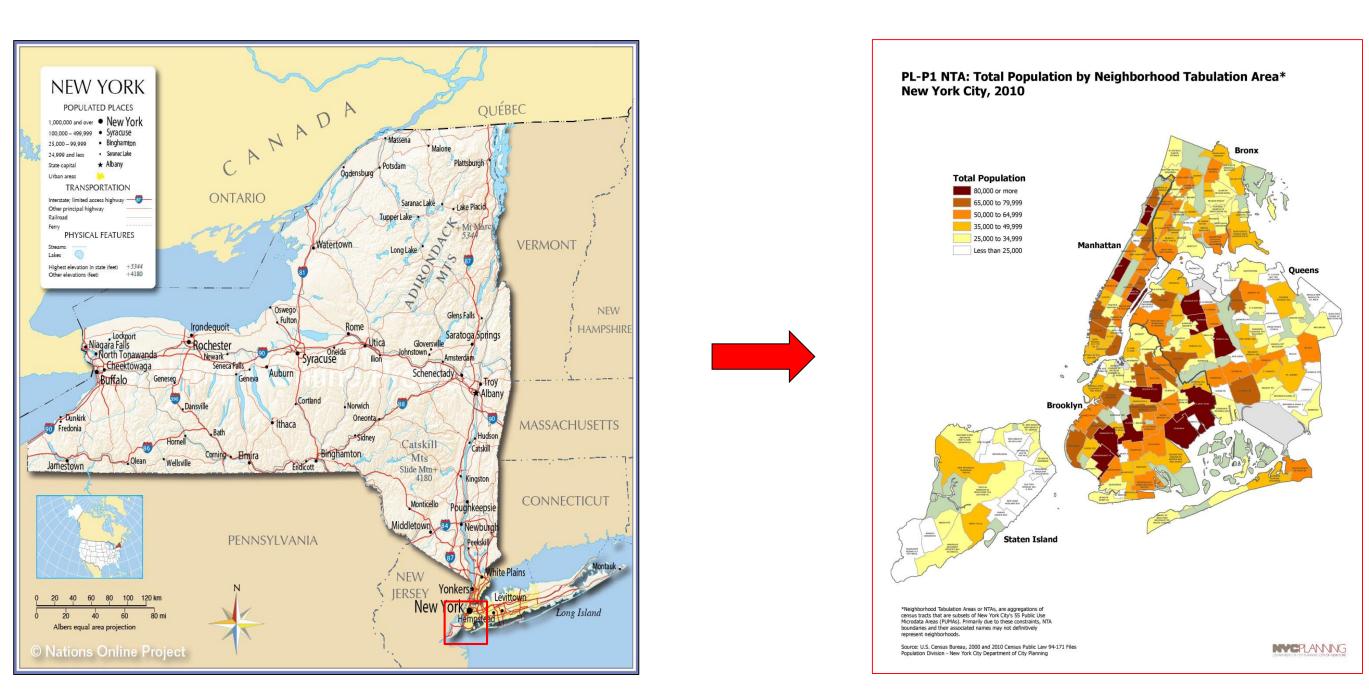


WILLIAMSBURG, BROOKLYN: GENTRIFICATION AT ITS 'BEST' IN NYC Peter J. Hutchins, Department of Geography & Planning, West Chester University

Abstract

From 1990 to 2012, the 'perfect storm' of an influx of highincome white homeowners, the displacement of populations of color and change in rental and owner-occupied properties plowed through New York City. Williamsburg, Brooklyn is well known throughout the country for its gentrification. Census data was gathered to observe whether Williamsburg gentrified more so than surrounding New York City neighborhoods. Spatial and statistical analyses of Williamsburg and 31 other neighborhoods and their gentrification showed that Williamsburg has become more gentrified than the other neighborhoods.

Key words: gentrification, Williamsburg, Brooklyn, Queens, Manhattan, NYC, NTA, displacement





About the Census Data

• Data gathered from:

- National-level Census (Short-Form)
- American Community Survey (Long-Form)
- NYC Census Neighborhood Tabulation Areas (NTAs)
- Variables tested:

✓ Race and Ethnicity


✓ Tenure

- ✓ Median Income
- ✓ Median House Value



Gentrification of NYC

- Improved public safety and resurgence of NYC water front real estate in the 1990s (Lonely Planet, 2015)
- Predominantly high-income White homeowners moved in to the Williambsurg and other NYC neighborhoods
- Lower-income residents, typically minorities, displaced due to the the growing cost of living



Gentrification of Williamsburg, Brooklyn (Feinberg, 2015)

Results & Conclusions

- All neighborhoods gentrified
- Williamsburg became more gentrified, relative to its surrounding neighborhoods, to a statistically significant degree (Lewandowski, 2015) only in that the population has become more white and had decreases in more rental properties than the other neighborhoods (Lewandowski, 2015)
- Applying Tobler's first Law of Geography, nearly every neighborhood in Brooklyn, Queens, and Manhattan is gentrified, gentrifying, or susceptible to gentrification

Gentrification in Williambsurg, Brooklyn


Methods


NITA
NTA
Stainway
Steinway Old Astoria
Astoria
Queensbridge/Ravenswood/Long Island City
Hunters Point/Sunnyside/West Maspeth
Woodside
Maspeth
Middle Village
Ridgewood
Glendale
Greenpoint
North Side/South Side
Williamsburg
East Williamsburg
DUMBO/Vinegar Hill/Downtown Brooklyn/Boerum Hill
Brooklyn Heights/Cobble Hill
Carroll Gardens/Columbia ST/Red Hook
Park Slope/Gowanus
Sunset Park West
Sunset Park East
Bay Ridge
Bath Beach
Battery Park City/Lower Manhattan
Chinatown
SoHo/TriBeCa/Civic Center/Little Italy
Lower East Side
East Village
West Village
Stuyvesant Town/Cooper Village
Gramercy
Hudson Yards/Chelsea/Flat Iron/Union Square
Murray Hill/Kips Bay

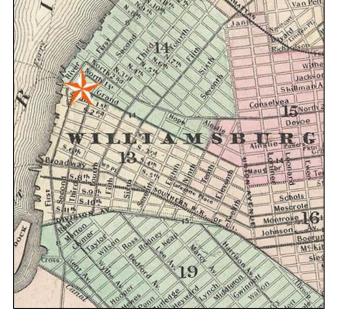
- measure gentrification
- neighborhoods
- neighborhoods

Sources

- 23, 2014. Accessed April 27, 2015. gentrification-with-googl-1594799132.
- Data Tests" February 26, 2015.
- City. Accessed January 27, 2015. city/history







Tests of Normality						
	Kolmogorov-Smirnov ^a			Shapiro-Wilk		
	Statistic	Df	Sig.	Statistic	df	Sig.
Median Income change	.166	32	.025	.871	32	.001
	.219	32	.000	.669	32	.000
White pop change	.146	32	.081	.905	32	.009
Pop color change	.082	32	.200*	.968	32	.048
Owner Occupied change	.173	32	.016	.929	32	.037
Renter Occupied	.245	32	.000	.781	32	.000

• Used variables and methods used by Dr. Lisa Bates in her Portland, Oregon study to identify and

• Analyzed change from 2000 to 2012 for all 32

• Wilcoxon Signed Rank Test used to test Williamsburg's significance among the 31 other

```
• Feinberg, Ashley. "Tracking Brooklyn's Rapid-Fire
  Gentrification With Google Street View." Gizmodo. June
  http://gizmodo.com/tracking-brooklyns-rapid-fire-
• Lewandoski, James. 2015. "Williamsburg and 31 NTA
• Lonely Planet. "New York City History." New York
  http://www.lonelyplanet.com/usa/new-york-
```